# Grid Location Service for Optimal Performance in MANETs

D Anand Avinash, Chandra Sekhar Muttangi<sup>2</sup>

<sup>1</sup> Mtech, Computer Science Department, MVR Engineering College, Vijayawada.

<sup>2</sup> Assistant Prof, Computer Science Department, MVR Engineering College, Vijayawada.

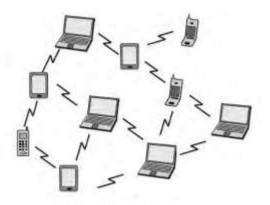
ABSTRACT: For achieving optimum performance over dynamic topologies like MANETs either topology based routing algorithms or position based routing algorithms were used. Location updates are essential for the latter's perspective. Each node needs to refresh and maintain its location information at random intervals with respect to a neighborhood update (NU) and a certain distributed location server update (LSU) in the network. Location inaccuracies raise the application costs leading to alternative node mobility models. The location update decisions on NU and LSU can be independently carried out without loss of optimality using a Markov Decision Process (MDP) model. For practicality the location update problem is implemented using a lowcomplexity learning algorithm (LSPI) that achieves a near optimal solution. Using a single location server update (LSU) in the network is unlikely to scale to a large number of mobile nodes; it cannot allow multiple network partitions to function normally in their own partition; and nodes near to each other gain no advantages-they must contact a potentially distant location server in order to communicate locally. We propose to use a distributed Grid location service (GLS) that is designed to address these

problems. GLS is fault-tolerant; and is not dependent on specially designated nodes. GLS supports large number of nodes.

Keywords: MANETs, Neighborhood update (NU), location server update (LSU), Markov Decision Process (MDP), a low-complexity learning algorithm (LSPI).

#### I. Introduction

Restricted to the base remote systems where every client straightforwardly corresponds with a right to gain entrance point or base station, a portable impromptu system, or MANET is a sort of remote specially appointed system [1]. It is a self arranging system of portable switches joined by remote connections with no right to gain entrance point. Each cell phone in a system is independent. The mobile phones are allowed to move aimlessly and compose themselves subjectively. At the end of the day, impromptu system doesn't depend on any altered base (i.e. the versatile impromptu system is framework less remote system. The Communication in MANET is occurring by utilizing multi-jump ways. Hubs in the MANET offer the remote medium and the topology of the system changes sporadically and alterably. In MANET, breaking of correspondence connection is exceptionally visit, as hubs are allowed to move to anyplace. The thickness of hubs and the quantity of hubs are relies on upon the applications in which we are utilizing MANET.MANET have offered ascent to numerous applications like Tactical systems, Wireless Sensor Network, Data Networks, Device Networks, and so forth. With numerous applications there are still some outline issues and difficulties to succeed.



Mobile Adhoc Network

# **A. Features of MANETs**

1) Distributed operation: There is no foundation network for the central control of the system operations; the control of the system is appropriated among the hubs [2]. The hubs (hub means node) included in a MANET ought to participate with one another and convey among themselves and every hub demonstrations as a transfer as required, to execute particular capacities, for example, routing and security.

2) Multi hop routing: When a node tries to send information to other nodes which is out of its communication range, the packet should be forwarded via one or more intermediate nodes. 3) Autonomous terminal: In MANET, each mobile node is an independent node, which could function as both a host and a router.

4) Dynamic topology: Nodes are free to move arbitrarily with different speeds; thus, the network topology may change randomly and at unpredictable time. The nodes in the MANET dynamically establish routing among themselves as they travel around, establishing their own network.

5) Light-weight terminals: In maximum cases, the nodes at MANET are mobile with less CPU capability, low power storage and small memory size.

6) Shared Physical Medium: The wireless communication medium is accessible to any entity with the appropriate equipment and adequate resources. Accordingly, access to the channel cannot be restricted.

# B. Application Possible scenarios/services in MANETS:

# **Tactical networks**

- Military communication and operations
- Automated battlefields

# **Emergency services**

- Search and rescue operations
- Disaster recovery
- Replacement of fixed infrastructure in case of environmental disasters
- Policing and fire fighting

• Supporting doctors and nurses in hospitals Commercial and civilian

• E-commerce: electronic payments anytime and anywhere

#### Environments

• Business: dynamic database access, mobile offices

• Vehicular services: road or accident guidance, transmission of road and weather conditions, taxi cab network, inter-vehicle networks

- Sports stadiums, trade fairs, shopping malls
- Networks of visitors at airports

#### Home and enterprise

• Home/office wireless networking

#### Networking

- Conferences, meeting rooms
- Personal area networks (PAN), Personal networks (PN)
- Networks at construction sites

### Education

- Universities and campus settings
- · Virtual classrooms
- · Ad hoc communications during meetings or lectures

#### Entertainment

- Multi-user games
- Wireless P2P networking

- Outdoor Internet access
- Robotic pets
- Theme parks

#### Sensor networks

• Home applications: smart sensors and actuators embedded in consumer electronics

• Body area networks (BAN)

• Data tracking of environmental conditions, animal movements, chemical/biological detection

#### **Context aware services**

• Follow-on services: call-forwarding, mobile workspace

• Information services: location specific services, time dependent services

- Infotainment: touristic information Coverage extension
- · Extending cellular network access
- Linking up with the Internet, intranets, etc.

# **Existing System:**

We contemplate the location service during a mobile ad-hoc network (MANET), where every node has to maintain its location data by 1) frequently updating its location data at intervals its neighboring region, that is named neighborhood update (NU), and 2) often updating its location data to bound distributed location server within the network, that is named location server update (LSU) [4] [5]. The tradeoff between the operation prices in location updates and therefore the performance losses of the target application owing to location inaccuracies (i.e., application costs) imposes a vital question for nodes to make a decision the optimal strategy to update their location data, where the optimality is within the sense of minimizing the general prices. In this existing system, we have a tendency to develop a model that pattern the location information based on the moving directions of the nodes.

The other operation is to update the node's location data at one or multiple distributed location servers. The Positions of the situation servers can be fastened (e.g., Home zone-based location services [3], [4]) or unfixed (e.g., Grid Location Service [5]). We tend to decision this operation location server update (LSU), that is sometimes implemented by uni-cast or multicast of the situation data message via multi-hop routing in MANETs. it's obvious that there's a tradeoff between the operation prices of location updates and also the performance losses of the target application within the presence of the situation errors (i.e., application costs).

On one hand, if the operations of NU and LSU are too frequent, the facility and communication bandwidth of nodes are wasted for those unnecessary updates [6]. On the opposite hand, if the frequency of the operations of NU and/or LSU isn't sufficient, the situation error can degrade the performance of the appliance that depends on the situation data of nodes (see [3] for a discussion of various location accuracy strategies needs for various applications). Therefore, to reduce the general prices, location update ways got to be rigorously designed.

#### **Proposed System**

212 www.ijdcst.com

GLS is another circulated area administration which tracks portable hub areas. GLS joined with geographic sending permits the development of specially appointed portable systems that scale to a bigger number of hubs than conceivable with past work. GLS is decentralized furthermore runs on the portable hubs themselves, obliging no altered base. Every portable hub intermittently redesigns a little set of different hubs (its area servers) with its present area. A hub sends its position upgrades to its area servers without knowing their genuine personalities, aided by a predefined requesting of hub identifiers and a predefined geographic progression. Inquiries for a versatile hub's area additionally utilize the predefined identifier requesting what's more spatial progression to discover an area server for that hub.

We depict a framework, Grid that joins an agreeable base with area data to execute steering in an expansive specially appointed system. We dissect Grid's area administration (GLS), demonstrate that it is right and productive, and present re-enactment results supporting our dissection.

#### 2-HOP RELAY ALGORITHM

Least-Squares Policy Iteration (LSPI) Algorithm

1	Select basis functions $\phi(s, a) = [\phi_1(s, a),, \phi_b(s, a)]^T$ ;
2	Initialize weight vector $w_0$ , sample set $D_0$ , stopping criterion $\epsilon$ ;
3	k = 0;
4	Repeat {
5	$\tilde{A} = 0, \tilde{b} = 0;$
6	For each sample $(s_i, a_i, r_{e,i}, s'_i) \in D_k$ :
7	Update $\delta_{k+1}(s_i^t)$ with the greedy improvement (33) or monotone improvement ((34)-(35) and/or (36)-(37));
8	$\tilde{A} \leftarrow \tilde{A} + \phi(s_i, a_i) [\phi(s_i, a_i) - (1 - \lambda)\phi(s'_i, \delta_{k+1}(s'_i))]^T$
9	$\tilde{b} \leftarrow \tilde{b} + \phi(s_i, a_i) \tau_{e,i};$
10	end
П	$w_{k+1} = \tilde{A}^{-1}\tilde{b};$
12	Update the sample set with possible new samples (i.e., $\mathcal{D}_{k+1})$
13	Until $  w_{k+1} - w_k   < \epsilon$

14 Return wk+1 for the learned policy

This algorithm also restricts packets to at most 2 hops. However, the difference lies in that it greedily chooses transmission opportunities involving smaller energy cost over other higher cost opportunities. An opportunity with higher cost is used only when the given input rate cannot be supported using all of the low cost opportunities. Thus, depending on the input rate, the algorithm uses only a subset of the transmission opportunities.

A moderate hub just needs to know it position and the positions of close-by hubs; that is sufficient data to hand-off each parcel through the neighbor that is topographically closest to a definitive end of the line. In spite of the fact that Grid advances parcels based absolutely upon neighborhood geographic data, it is profoundly likely that parcels are likewise approaching their objective as measured by the number of remaining jumps to the objective. Since hubs just need neighborhood data, paying little heed to the aggregate system size, geographic sending is alluring for extensive scale systems.

Notwithstanding, to be valuable in a bigger setting, a framework focused around geographic sending must likewise give an instrument to sources to take in the positions of ends of the line. To save versatility, this area administration must permit questions and overhauls to be performed utilizing just a hand sized scoop of messages. Obviously, the area administration itself must work utilizing just geographic sending. It ought to likewise be adaptable in the accompanying faculties:

1. No node should be a bottleneck—the work of maintaining the location service should be spread evenly over the nodes.

2. The failure of a node should not affect the reach ability of many other nodes.

3. Queries for the locations of nearby hosts should be satisfied with correspondingly local communication. This would also allow operation in the face of network partitions.

4. The per-node storage and communication cost of the location service should grow as a small function of the total number of nodes.

Most existing ad hoc routing systems distribute either topology information on the other hand questions to all hubs in the system. Some, for example, DSDV [16], are proactive; they persistently keep up course passages for all ends. Different procedures are receptive, and develop courses to ends as they are needed. This incorporates frameworks for example, DSR [10], AODV [15], and Tora [14]. Broch et al. [4] and Johansson et al. [9] each one give reviews of these specially appointed directing procedures, alongside relative estimations utilizing little (30-50 hub) Framework's primary reenactments. commitment contrasted with these works is expanded versatility.

# **GLS Results:**

The results in this area include just GLS (and geographic sending), without any information movement. The default reenactment parameters for

this area are a 802.11 radio data transmission of 1 Megabit for every second, and a correspondence display in which every hub starts a normal of 15 area questions to arbitrary ends over the course of the 300 second reproduction, beginning at 30 seconds. The area upgrade limit separation is a paramount parameter that may need to be tuned. Hence we present results for three estimations of the limit: 110, 160, and 210 meters.

In this paper, the message overhead of the Grid and DSR protocols. Only protocol packets are included. In the case of Grid, these are HELLO table 1, GLS update, and GLS query and reply packets (table 1).

In the case of DSR, these are route request, reply, cached reply packets etc. DSR produces less protocol overhead for small networks, while Grid produces less overhead for large networks. At 400 nodes and above, DSR suffers from network congestion. Almost Half of the route reply and cache reply messages are dropped due to congestion which causes DSR to inject even more route requests into the network.

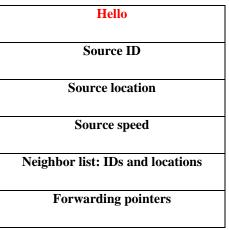
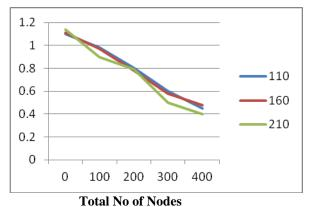


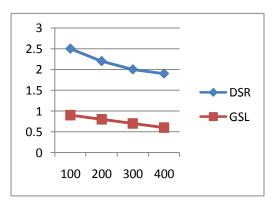
Table: 1 HELLO packet fields.

Also, as the network grows larger and congestion builds up, the source route is more vulnerable to failure which will also induce DSR source nodes to send more route request packets. DSR's overhead drops at 700 nodes because it could not send much more packets in the presence of congestion.

We present overhead in terms of packets rather than bytes because medium acquisition overhead dominates actual packet transmission in 802.11, particularly for the small packets used by Grid.



GLS success rate as a function of total no of nodes.



Differences between DSR and GSL node transfer.

# **Conclusion:**

Wireless innovation can possibly significantly improve the arrangement of information systems. Generally this potential has not been satisfied: most remote systems utilize expensive wired foundation for everything except the last bounce. Impromptu systems can satisfy this potential since they are not difficult to send: they oblige no framework what's more arrange themselves naturally. We have versatile introduced a impromptu systems administration convention with essentially preferable scaling properties over past conventions. Despite the fact that to a degree entangled to comprehend, our convention is exceptionally easy to actualize. From various perspectives the two features of our framework, geographic sending and the GLS, work in generally comparative ways. Geographic sending moves bundles along ways that bring them closer to the objective in physical space, just thinking about hubs with adjacent areas at each one stage along the way. GLS moves parcels along ways that bring them closer to the objective in ID space, utilizing just data about hubs with close-by Ids at each one stage along the way. Both instruments are adaptable in light of the fact that they just need neighborhood data in their particular spaces.

# References

1 Basagni, S., Conti, M., Giordano S., and Stojmenovic, I. (Eds.) Ad Hoc Networking.IEEE Press Wiley, New York, 2003.

2 Chlamtac, I., Conti, M., and Liu, J. J.-N. Mobile ad hoc networking: imperatives and challenges. Ad Hoc Networks, 1(1), 2003,pp. 13–64.

[3] I. Stojmenovic, "Home Agent Based Location Update and Destination Search Schemes in Ad Hoc Wireless Networks," Technical Report TR- 99-10, Comp. Science, SITE Univ. Ottawa, Sept. 1999. [4] J. Li et al., "A Scalable Location Service for Geographic Ad Hoc Routing," Proc. ACM MobiCom, pp. 120-130, 2000.

[5] Y.B. Ko and N.H. Vaidya, "Location-Aided Routing (LAR) in Mobile Ad Hoc Networks," ACM/Baltzer Wireless Networks J., vol. 6, no. 4, pp. 307-321, 2000.

[6] Gregory G. Finn. Routing and addressing problems in large metropolitan-scale internetworks. ISI/RR-87-180, ISI, March 1987.

[7] CMU Monarch Group. CMU Monarch extensions tons.K)L'L\_MONQP'PSR'R'ROT`\_hSU\_W[i\_YSKO TQY)]sTgY \_\OTgZ\_c\_\P.

[8] Per Johansson, Tony Larsson, Nicklas Hedman, Bartosz Mielczarek, and Mikael Degermark. Scenario-based performance analysis of routing protocols for mobile ad-hoc networks. In *Proc. ACM/IEEE MobiCom*, pages 195–206, August 1999.

[9] David B. Johnson. Routing in ad hoc networks of mobile hosts. In *Proc. of the IEEE Workshop on Mobile Computing Systems and Applications*, pages 158–163, December 1994.

[10] D. R. Karger, E. Lehman, T. Leighton, M. Levine, D. Lewin, and R. Panigrahy. Consistent hashing and random trees: Distributed caching protocols for relieving hot spots on the world wide web. In *Proc. 29th ACM Symposium on Theory of Computing*, pages 654–663, May 1997.

[11] Brad Karp and H. T. Kung. GPSR: Greedy perimeter stateless routing

for wireless networks. In *Proc. ACM/IEEE MobiCom*, August 2000.

[12] Young-Bae Ko and Vaidya Nitin H. Location-Aided Routing (LAR) in mobile ad hoc networks. In *Proc. ACM/IEEE MobiCom*, pages 66–75, October 1998.

[13] Vincent D. Park and M. Scott Corson. A highly adaptive distributed routing algorithm for mobile wireless networks. In *Proc. IEEE Infocom*, pages 1405–1413, April 1997.

[14] Charles Perkins, Elizabeth Royer, and Samir R.
Das. Ad hoc On demand Distance Vecor (AODV)
routing. Internet draft (work in progress), Internet
Engineering Task Force, October 1999.
K)c\_i\_L'L\_W\_MOd'L\_NQPj')PSa[R'Z\_R'L'ROd\_j

 $Tg_a[WZ[\_U\_L'deZ\_L\_TQhjS\_i)W)^_h[c'P)X\_afU)$  $j\_L\_k'teZ[i'TnU\_L)o'Z\_LL\_j[c'i\_W\_d)L\_]_P.$ 

[15] Charles E. Perkins and Pravin Bhagwat. Highly dynamic Destination-Sequenced Distance-Vector routing (DSDV) for mobile computers. In *Proc. ACM SIGCOMM Conference (SIGCOMM '94)*, pages 234–244, August 1993.

[16] Paul F. Tsuchiya. The Landmark hierarchy: A new hierarchy for routing in very large networks. In *Proc. ACM SIGCOMM Conference (SIGCOMM '88)*, pages 35–42, August 1988.

[17] Paul F. Tsuchiya. Landmark routing: Architecture, algorithms, and

issues. MTR-87W00174, MITRE, May 1988.